

# WOODALL'S Complete Site Listings

All privately-owned campgrounds personally inspected by Woodall Representatives Greg and Maureen Baron. Unless otherwise noted, all parks listed have flush toilets and hot showers.

# Charlestown

(W) **Burlingame State Park** (Washington) From Jct Hwy 2, Hwy 212 & Hwy 1: Go 3.6 S on Hwy 1, then 2/10 mi W on Camping Area exit ramp, then 1/10 mi N on Klondike Rd. Enter on R. FACILITIES: 700 sites, 700 no hkups, 36 pull-thrus, cabins, shower\$, full svc store, ice, picnic tables, fire rings, wood. **RECREATION**: rec hall, coin games, lake swim, boating, canoeing, kayaking, ramp, 20 canoe rentals, lake fishing, bsktball, playground, activities (wkends), sports field, hiking trails, v-ball. No pets. Partial handicap access. Open Apr 15 - Oct 31. Phone: (401)322-7994

## Portsmouth

(SW) Melville Ponds Campground (City Park) (Newport) N'bound: from jct Hwy 138 & Hwy 114: Go 4-3/4 mi N on Hwy 114, then 1/2 mi W on Stringham Rd, then 1/2 mi N on Sullivan Rd. S'bound: from jct Hwy 24 & Hwy 114: Go 1-1/2 mi S on Hwy 114, then 1/2 mi W on Stringham, then N on Sullivan. FACILITIES: 133 sites, 35 W&E, 35 full hkups, 63 no hkups, some extd stay sites, ice, picnic tables, fire rings, wood. RECREATION: pavilion, boating, electric motors only, canoeing, pond fishing, playground, sports field, hiking trails, v-ball. Rec open to public. Pets welcome. Partial handicap access. Open Apr 1 - Oct 31. Handicapped Accessible Pier.

Phone: (401)682-2424





All privately-owned campgrounds personally inspected by Woodall Representatives Chip and Pat Dennis.

Unless otherwise noted, all parks listed have flush toilets and hot showers.

## Anderson

☑ (SW) Sadlers Creek State Recreation Park (Anderson) From jct I-85 (exit 14) and Hwy 187: Go 14 mi S on Hwy 187, then 1 mi W on Sadlers Creek Rd. FACILITIES: 62 sites, 52 W&E, (20/30 amps), 10 no hkups, 8 pull-thrus, 10 sites for tents only, picnic tables. RECREATION: pavilion, boating, ramp, lake fishing, playground, hiking trails. Pets welcome. Open all yr.

Phone: (864)226-8950

#### Beaufort

**2** Hunting Island State Park (Beaufort) From jct Hwy 170 & US 21: Go 16 mi SE on US 21. FACIL-ITIES: 183 sites, 173 W&E, 10 no hkups, 43 pullthrus, 10 sites for tents only, cabins, Itd groc, ice, picnic tables. RECREATION: saltwater swim, boating, kayaking, ramp, dock, saltwater fishing, activities, hiking trails. Pets welcome. Open all yr. Phone: (843)838-2011

## **Calhoun Falls**

(N) Calhoun Falls State Recreation Area (Abbeville) From town: Go 1/2 mi N on Hwy 81. Enter on L. FACILITIES: 100 sites, 86 W&E, (20/30 amps), 14 no hkups, 31 pull-thrus, 14 sites for tents only, laundry, Itd groc, marine gas, picnic tables, fire rings. RECREATION: rec hall, pavilion, lake swim, boating, ramp, dock, rowboat rentals, lake fishing, bsktball, playground, tennis, hiking trails. Pets welcome. Open all yr. Phone: (864)447-8267

# Chapin

**G** (SW) **Dreher Island State Recreation Area** (Newberry) From jct I-26 (exit 91) & Hwy 48: Go W on Hwy 48, then 1/8 mi S on US 76, then 4 mi S on CR 29, then 3 mi S on Hwy 231 (Dreher Isl Rd). **FACILI-TIES**: 112 sites, 97 W&E, (20/30 amps), 15 no hkups, 7 pull-thrus, 15 sites for tents only, cabins, Itd groc, marine gas, picnic tables, fire rings. **RECREATION**: rec hall, boating, ramp, lake fishing, playground, hiking trails. Pets welcome. Open all yr. Phone: (803)364-4152

# Charleston

Phone: (843)571-1271 Address: 4375 State Highway 162, Hollywood, SC 29449 Lat/Lon: 32.77797/-80.15007 Email: lakeairerv@juno.com Web: www.lakeairerv.com

# South Carolina

(W) Oak Plantation Campground (Charleston) From west jct I-526 & US 17 South: Go 4 mi SW on US 17. Enter on R. 🔶 🏷 🏷 FACILITIES: 298 sites, 80 W&E, 144 full hkups, (20/30/50 amps), 74 no hkups, 87 pull-thrus, no tenting, laundry, Itd groc, ice, picnic tables, wood. pavilion, swim pool, lake fishing, playground, horseshoes, sports field. Pets welcome. Open all yr. Clubs welcome. Rate in 2010 \$26-35 for 2 persons. MC/VISA/DISC

Phone: (866)658-2500

Address: 3540 Savannah Hwy, Charleston, SC 29455

Lat/Lon: 32.80307/-80.10732

Email: info@oakplantationcampground.com Web: www.oakplantationcampground.com

#### Dillon

▲ (S) Little Pee Dee State Park (Dillon) From jct US 301 & Hwy 9: Go 9 mi SE on Hwy 9, then 2 mi SW on CR 22 (State Park Rd). FACILITIES: 50 sites, 32 W&E, (20/30 amps), 18 no hkups, 4 pull-thrus, 18 sites for tents only, picnic tables. **RECREATION**: boating, rowboat/pedal boat rentals, lake fishing, playground, hiking trails. Pets welcome. Partial handicap access. Open all yr. Phone: (843)774-8872

## Edisto Island

**Q** (S) Edisto Beach State Park (Charleston) From jct US 17 & Hwy 174: Go 28 mi S on Hwy 174. FACILITIES: 116 sites, 111 W&E, (30/50 amps), 5 no hkups, 3 pull-thrus, 5 sites for tents only, cabins, pic-nic tables. RECREATION: saltwater swim, boating, and the set of the s canoeing, ramp, saltwater fishing, playground, activities, hiking trails. Pets welcome. Open all yr. Phone: (843)869-2756

#### **Fair Play**

 G (W) Lake Hartwell State Recreation Area (Oconee) At jct I-85 & Hwy 11. FACILITIES: 128 sites, 115 W&E, (20/30 amps), 13 no hkups, 8 pullthrus, 13 sites for tents only, laundry, ltd groc, picnic tables. RECREATION: boating, ramp, lake fishing, playground, hiking trails. Pets welcome. Open all yr. Phone: (864)972-3352

#### Greenwood

C (E) Lake Greenwood State Recreation Area (Greenwood) From jct US 178-25 & Hwy 34: Go 14 mi E on Hwy 34, then 3 mi N on Hwy 702: FACILI-TIES: 125 sites, 125 W&E, (20/30 amps), O no hkups, 32 pull-thrus, 0 sites for tents only, Itd groc,

ice, picnic tables. RECREATION: rec hall, boating, ramp, lake fishing, hiking trails. Pets welcome. Open all vr.

Phone: (864)543-3535

#### Longs

(SE) WillowTree Resort (Horry) From jct SC-9 and SC 905: Go 1-3/4 mi NE on SC 905, then 1-1/2 mi N on Old Buck Creek Rd. Enter on R. ♦♦♦♦♦FACILITIES: 106 sites, 106 full hkups, (20/30/50 amps), some extd stay sites, 98 pull-thrus, no tenting, cabins, laundry, Itd groc, ice, picnic tables, fire rings, grills, wood. ATION: rec hall, rec room/area, coin games, swim pool, wading pool, lake swim, hot tub, boating, electric motors only, canoeing, canoe/6 pedal boat/5 motorboat rentals, lake fishing, fishing supplies, bsktball, 12 bike rentals, playground, activities, horseshoes, hiking trails, v-ball. Pets welcome. Partial handicap access. Open all yr. Clubs welcome. Rate in 2010 \$30-88 per family. MC/VISA/DISC. Member ARVC, CARVC.

Phone: (866)207-2267 Address: 520 Southern Sights Drive, Longs, SC 29568

Lat/Lon: 33.97505/-78.71937 Email: reservations@willowtreervr.com

Web: www.willowtreervr.com

#### Mccormick

ⓐ (W) Baker Creek State Park (McCormick) From jct Hwy 28 & US 378: Go 3-1/2 mi SW on US 378, then 1 mi N on park road. Enter on L. FACILI-TIES: 100 sites, 50 W&E, (20/30 amps), 50 no hkups, 8 pull-thrus, 50 sites for tents only, picnic the state of the state o tables. **RECREATION:** pavilion, boating, ramp, lake fishing, playground, hiking trails. Pets welcome. Partial handicap access. Open all yr. Phone: (864)443-2457

(SE) Hamilton Branch State Recreation Area (McCormick) From town: Go 12 mi SE on US-221. FACILITIES: 140 sites, 140 W&E, (20/30 amps), 10 pull-thrus, picnic tables. **RECREATION:** boating, ramp, dock, lake fishing, playground. Pets welcome. Open all yr.

Phone: (864)333-2223

# **Murrells Inlet**

(SW) Huntington Beach State Park (Georgetown) Westbound, from jct Hwy-544 & US-17: Go 3 mi S on US-17. FACILITIES: 137 sites, 107 W&E, 24 full hkups, (20/30 amps), 6 no hkups, 2 pull-thrus, 6 sites for tents only, ice, picnic tables



**RECREATION:** rec hall, saltwater swim, saltwater fishing, bike rental, activities, hiking trails. Pets welcome. Open all yr. Phone: (843)237-4440

#### Myrtle Beach

(N) Apache Family Campground (Horry) From jct US 501 & US 17: Go 9-3/4 mi N on US 17, then 1/2 mi E on Chestnut Rd, then 1/4 mi S on Kings Rd. Enter on L. 🔷 🌣 🗢 FACILITIES: 937 sites, 6 W&E, equipped pavilion, coin games, swim pool, wading pool, saltwater swim, saltwater fishing, fishing supplies, bsktball, playground, activities, v-ball. Rec open to public. Pets welcome breed restrict, quantity restrict. Partial handicap access. Open all yr. Clubs welcome. Rate in 2010 \$27-58 for 4 persons. MC/VISA. Member ARVC, CARVC.

Phone: (800)553-1749

Address: 9700 Kings Rd, Myrtle Beach, SC

Lat/Lon: 33.76909/-78.78801 Web: www.apachefamilycampground.com

(S) Lakewood Camping Resort (Horry) From jct US 501 & 544: Go E 14 mi on Hwy 544, then N 1/2 mi on US 17 Bus. Enter on R.

#### FUN FOR THE WHOLE FAMILY

You choose-oceanfront or shaded camping, all with WI-FI! Then enjoy great new water attractions, fish-ing, miniature golf, pool parties, canoe and kayak rentals, planned activities for the kids & teens, bon-fires and more.

central location, cabins, laundry, full svc store, ice, picnic tables, wood.

pichic tables, Wood.
♦ ♦ ♦ RECREATION: rec hall, rec room/area, equipped pavilion, coin games, 2 swim pools, wad-ing pool, saltwater swim, hot tub, canoeing, kayak-ing, 9 canoe/10 kayak/20 pedal boat rentals, saltwater/lake/pond fishing, fishing supplies, mini-golf (\$), golf nearby, bsktball, 40 bike rentals, play-ground, 3 shuffleboard courts, activities, horse-shoes, v-ball, local tours.

Pets welcome breed restrict. Partial handicap access Open all yr. Clubs welcome. Rate in 2010 \$26-65 for 5 persons. MC/VISA/DISC. ATM. Member ARVC, CARVC

Phone: (843)238-5161

Address: 5901 S Kings Hwy, Myrtle Beach, SC 29575-4997 Lat/Lon: 33.63420/-78.95652

Email: info@lakewoodcampground.com Web: www.lakewoodcampground.com SEE AD THIS PAGE

Comparing Com Sites Open June, July & Aug. Phone: (843)238-5325

(NE) Myrtle Beach Travel Park (Horry) From G (NE) Myrtle Beach Travel Park (Holly) From jct US-501 & US-17: Go 9-3/4 mi N on US-17, then 1/2 mi E on Chestnut Rd, then 1/4 mi N on Kings Rd. Enter on R. ♦♦♦♦♦FACILITIES: 1100 sites, 20 W&E, 1080 full hkups, (20/30/50 amps), some extd stay sites, 500 pull-thrus, 20 sites for tents only, laundry, full svc store, ice, picnic tables. ����RECREATION: rec room/area, pavilion, coin games, 3 swim pools, wading pool, saltwater swim, hot tub, dock, saltwater/pond fishing, bsktball, playground, activities, hiking trails, v-ball, local tours. Pets welcome. Partial handicap access. Open all yr. Clubs welcome. Rate in 2010 \$32-62 for 4 persons. MC/VISA/DISC/AMEX. Member ARVC, CARVC.

Phone: (800)255-3568 Address: 10108 Kings Rd, Myrtle Beach, SC 29572 Lat/Lon: 33.77757/-78.77362

Email: timbryant@scrr.com Web: www.myrtlebeachtravelpark.com

(S) Ocean Lakes Family Campground (Horry) From jct US-501 & SC Hwy 544: Go 14 mi E on SC Hwy 544. Enter at end. 🔷🗇🗇🇇 FACILITIES: 3447 sites, 3447 full hkups, (20/30/50 amps), many extd stay sites, 893 pull-thrus, cabins, laundry, full coin games, 3 swim pools, wading pool, saltwater swim, saltwater/lake fishing, fishing supplies, mini-golf (\$), bsktball, 15 bike rentals, playground, 3 shuffleboard courts, activities, horseshoes, v-ball, local tours. Pets welcome breed restrict. Partial handicap access. Open all yr. Clubs welcome. Rate in 2010 \$27-67 per family. MC/VISA/DISC. ATM. Member ARVC, CARVC.

Phone: (800)876-4306 Address: 6001 S. Kings Highway, Myrtle Beach,

SC 29575 Lat/Lon: 33.62897/-78.96236

Email: camping@oceanlakes.com Web: www.oceanlakes.com

Comparison of the second s (30/50 amps), some extd stay sites, 39 pull-thrus, 19 sites for tents only, covered area w/picnic table, laundry, full svc store, ice, picnic tables. equipped pavilion, coin games, 3 swim pools, wad-ing pool, saltwater swim, 4 canoe/15 pedal boat rentals, saltwater/lake/pond fishing, fishing supplies, mini-golf (\$), bsktball, playground, activities, local tours. Pets welcome breed restrict. Partial handicap access. Open all yr. Facilities fully operational Easter Wknd, then memorial Day - Labor Day. Clubs wel-come. Rate in 2010 \$27-73 for 4 persons. MC/VISA. ATM. Member ARVC, CARVC. CCUSA Discount.

Phone: (800)443-2267 Address: 5401 S Kings Hwy, Myrtle Beach, SC 29575 Lat/Lon: 33.64191/-78.94713 Email: pirateland@pirateland.com Web: www.pirateland.com

#### Pickens

**G** Table Rock State Park (Pickens) From jct Hwy 183 & US 178: Go 9 mi N on US 178, then 4 mi E on Hwy 11, then 1 mi N on park road. FACILITIES: 100 sites, 94 W&E, (20730 amps), 6 no hkups, 27 pull-thrus, 23 sites for tents only, cabins, laundry, Id groc, picnic tables. RECREATION: rec hall, lake swim, boating, canoeing, kayaking, ramp, canoe/pedal boat rentals, lake fishing, mini-golf, activities, hiking trails. Pets welcome. Open all yr. Phone: (864)878-9813

#### Rock Hill

(N) Ebenezer Park (York) From jct I-77 & SR 161 (exit 82): Go 3/4 mi W on SR 161 to Mt. Gallant Rd., then 4 mi NE to Boatshore Rd., then 1/2 mi E to park. Enter on L. FACILITIES: 69 sites, 69 full hkups, 3 pull-thrus, picnic tables, fire rings, grills. RECRE-ATION: lake swim, boating, canoeing, kayaking, ramp, dock, lake fishing, playground, hiking trails, v-ball. Partial handicap access. Open all yr. No reservations. Max stay 14 days. Phone: (803)366-6620

#### Walhalla

(NE) Devils Fork State Park (Oconee) From jct Contexp Fork State Park (Oconee) From Jac Hwy 183 & Hwy 11: Go 13 mi NE on Hwy 11, then 3 mi N on Hwy 25. FACILITIES: 84 sites, 59 W&E, (20/30 amps), 25 no hkups, 5 pull-thrus, 25 sites for tents only, cabins, laundry, ltd groc, ice, picnic tables, fire rings, grills, wood. **RECREATION:** boat-ing, ramp, lake fishing, playground, hiking trails. Pets welcome. Open all yr. Phone: (864)944-2639

Connec. (GOV) 4442039 (M) Oconee State Park (Oconee) From jct Hwy-11 & Hwy-28: Go 10 mi NW on Hwy-28, then 2 mi N on Hwy-107. FACILITIES: 155 sites, 140 W&E, (20/30 amps), 15 no hkups, 46 pull-thrus, 15 sites for tents only, cabins, laundry, Itd groc, ice, pic-nic tables. RECREATION: rec hall, lake swim, cance-ing, rowhoat/cance/needal heat rontate. Jeka fishing. ing, rowboat/canoe/pedal boat rentals, lake fishing, mini-golf, playground, activities, hiking trails. Pets welcome. Partial handicap access. Open all yr. Phone: (864)638-5353

# **South Carolina**

#### Wedgefield

(S) Poinsett State Park (Sumter) From jct Hwy 763 & Hwy 261: Go 6 mi S on Hwy 261, then 3 mi W on CR 34 & park road. FACILITIES: 50 sites, 24 W&E, (20/30 amps), 26 no hkups, 25 sites for tents only, cabins, picnic tables. **RECREATION:** row-boat/pedal boat rentals, lake fishing, playground, hiking trails. Pets welcome. Open all yr. Phone: (803)494-8177

#### Winnsboro

(E) Lake Wateree State Recreation Area (Fairfield) From jct I-77 (exit 41) & Hwy 41: Go 3 mi E on Hwy 41, then 3 mi N on US 21, then 5-1/2 mi E on Secondary Rd 101 (River Rd). Enter on L. FACIL-ITIES: 72 sites, 72 W&E, (20/30 amps), 5 pull-thrus, Itd groc, marine gas, picnic tables. RECREATION: boating, ramp, dock, lake fishing, playground, hiking trails. Pets welcome. Open all yr. Phone: (803)482-6401

#### York

E) Kings Mountain State Park (York) From jct Hwy 5 & US 321: Go 4 mi N on US 321, then 9 mi NW on Hwy 161, then 2 mi W on park road. FACILITIES: 125 sites, 115 W&E, (20/30 amps), 10 no hkups, 30 pull-thrus, 10 sites for tents only, laun-hkups, 30 pull-thrus, 10 sites for tents only, laundry, picnic tables. RECREATION: lake swim, canoeing, rowboat/canoe/pedal boat rentals, lake fishing, mini-golf, playground, activities, hiking trails. Pets welcome. Open all yr. Phone: (803)222-3209

Find a Campground Woodall's Does Not List? Tell Us About It At www.woodalls.com!



**WOODALL'S** Complete Site Listings

#### All privately-owned campgrounds personally inspected by Woodall Representatives Duane and Bev Finger.

Unless otherwise noted, all parks listed have flush toilets and hot showers.

## Aberdeen

(W) Mina Lake SRA (Brown) From jct US 12 & US 281: Go 10-1/2 mi W on Hwy 12,

on access roads.



FACILITIES: 37 sites, 36 E, (30 amps), 1 no hkups, covered area w/picnic table, cabins, picnic tables, fire rings, grills, wood.

then 1-1/2 mi N, 1/2 mi W & 1/2 mi S

RECREATION: pavilion, lake swim, boating, ramp, dock, lake fishing, play equipment, horseshoes, hiking trails, v-ball.

Pets welcome. Partial handicap access. Open all yr. Phone: (605)626-3488

Address: 37908 Youth Camp Rd, Aberdeen, SD 57401 Lat/Lon: 45.444641/-98.740936 Email: minalake@state.sd.us Web: www.sdparks.info SEE AD PIERRE PAGE 77

(NW) Richmond Lake Recreation Area From ict



US 12 & US 281: Go 4 mi W on Hwy 12, then 5 mi N, 1 mi W & 1 mi N on access roads. FACILITIES: 24 sites, 22 E, (30 amps),

2 no hkups, 3 pull-thrus, covered area w/picnic table, cabins, picnic tables, fire rings, grills, wood.

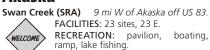
RECREATION: pavilion, lake swim, boating, canoeing, ramp, dock, lake fishing, playground, horseshoes, sports field, hiking trails, v-ball

Pets welcome. Partial handicap access. Open all yr. Facilities fully operational May 1 - Sep 30.

Phone: (605)626-3488 Address: 37908 Youth Camp Rd, Aberdeen, SD 57401 Lat/Lon: 45.532989/-98.619005 Email: richmond@state.sd.us

Web: www.sdparks.info SEE AD PIERRE PAGE 77

## Akaska



Pets welcome. Partial handicap access. Open all yr

Phone: (605)765-9410 Address: 16157 A W Whitlock Rd, Gettysburg, SC 57442 Email: swancreek@state.sd.us Web: www.sdparks.info

**SEE AD PIERRE PAGE 77** 

Find articles on Family Camping updated daily at www.woodalls.com

Subscribe to receive daily RSS updates at blog.woodalls.com and get the latest RV & Camping Information

## Arlington

(N) Lake Poinsett SRA From jct US 14 & US 81: Go 12 mi N on US 81, then 2 mi E on



Lake Rd FACILITIES: 112 sites, 108 E, (30 amps), 4 no hkups, 10 pull-thrus, cab-

ins, picnic tables, wood. RECREATION: lake swim, boating, canoeing, ramp, dock, lake fishing, bsktball, playground, horseshoes, hiking trails, v-ball.

Pets welcome. Partial handicap access. Open all yr. Facilities fully operational May 1 - Sep 30.

Phone: (605)627-5441 Address: 46109 202nd St, Bruce, SD 57220 Lat/Lon: 44.534417/-97.086833 Email: lakepoinsett@state.sd.us Web: www.sdparks.info

**SEE AD PIERRE PAGE 77** 

#### **Belle Fourche**

Rocky Point RA From jct US 85 & US 212: Go 8 mi E on US 212. Enter on L.



FACILITIES: 61 sites, 50 E, 11 no hkups

RECREATION: pavilion, boating, ramp, lake fishing, play equipment, horseshoes.

Partial handicap access.

Phone: (605)641-0023 Address: c/o Black Hills Trails - 11361 Nevada Gulch Rd, Lead, SD 57754 Email: rockypoint@state.sd.us Web: www.sdparks.info

SEE AD PIERRE PAGE 77

# Beresford

(S) Union Grove SP (Union) From jct I-29 & Hwy 46: Go 11 mi S on I-29 to exit 38, then



1/2 mi E & 1 mi S on CR.

FACILITIES: 25 sites, 17 E, (20/30 amps), 8 no hkups, 6 pull-thrus, covered area w/picnic table, picnic tables, fire rings, grills, wood.

RECREATION: pavilion, playground, sports field, hiking trails.

Pets welcome. Partial handicap access. Open all yr. Facilities fully operational May 1 - Oct 30.

Phone: (605)987-2263 Address: 28767 482nd Ave, Canton, SD 57013 Lat/Lon: 42.920242/-96.785322 Email: newtonhills@state.sd.us Web: www.sdparks.info

**SEE AD PIERRE PAGE 77** 

# **Big Stone Lake**



Big Stone Island (SNA) On Big Stone Lake. FACILITIES: no tenting. **RECREATION:** canoeing, hiking trails.

Pets welcome. Open all yr. Phone: (605)432-6374 Address: RR1, Corona, SD 57227 Email: hartford@state.sd.us Web: www.sdparks.info

**SEE AD PIERRE PAGE 77** 

#### **Black Hills**

WELCOM

Mickelson Trail (SRA) In the Black Hills, runs from Edgemont to Deadwood. FACILITIES: no tenting.

**RECREATION:** river fishing, hiking trails.

Pets welcome. Open all yr. Phone: (605)584-3896 Address: 11361 Nevada Gulch Rd, Lead, SD 57754 Email: mickelsontrail@state.sd.us Web: www.sdparks.info **SEE AD PIERRE PAGE 77** 

# Brandon

Beaver Creek (SNA) 5 mi SE of Brandon off I-90 (exit 406).

FACILITIES: no tenting, non-flush toi-WELCOM lets only, picnic tables. RECREATION: pavilion, lake fishing,

hiking trails. Pets welcome. Partial handicap access. Open all yr. Phone: (605)594-3824

Address: 25495 485th Ave, Garretson, SD 57030

Email: palisadespark@state.sd.us Web: www.sdparks.info

#### SEE AD PIERRE PAGE 77

Big Sioux (SRA) 4 mi SW of Brandon off I-90 (exit 406).



FACILITIES: 50 sites, 43 E, 7 no hkups, 7 sites for tents only, cabins, picnic tables

**RECREATION:** pavilion, lake fishing, playground, hiking trails, v-ball.

Pets welcome. Open all yr. Phone: (605)582-7243

Address: 410 Park Ave, Brandon, SD 57005 Lat/Lon: 43.573046/-96.594379 Email: bigsioux@state.sd.us Web: www.sdparks.info

SEE AD PIERRE PAGE 77

## Brookings



Oakwood Lakes SP (Brookings) From jct US 14 & I-29: Go 7 mi N on I-29, then 11-1/2 mi W on Hwy 30, then 1 mi N on Park Rd. FACILITIES: 138 sites, 130 E, (30

amps), 8 no hkups, 5 sites for tents only, covered area w/picnic table, cabins, picnic tables, fire rings, grills, wood.

RECREATION: pavilion, lake swim, boating, canoeing, kayaking, ramp, dock, canoe rentals, lake fish-ing, bsktball, playground, horseshoes, sports field, hiking trails, v-ball.

Pets welcome. Partial handicap access. Open all yr. Phone: (605)627-5441 Address: 20247 Oakwood Dr, Bruce, SD

57220 Lat/Lon: 44.449753/-96.981982

Email: oakwoodlakes@state.sd.us Web: www.sdparks.info

SEE AD PIERRE PAGE 77

## Burke

Burke Lake (SRA) 2 mi E of Burke off of US 18.



FACILITIES: 16 sites, 16 no hkups, non-flush toilets only, picnic tables. **RECREATION:** pavilion, boating, canoeing, kayaking, ramp, dock, lake fishing, hiking trails.

Pets welcome. Open all yr.

Avectoric: 05)337-2587 Address: 35316 SD Hwy 44, Platte, SD 57369 Lat/Lon: 43.183192/-99.260023 Email: snakecreek@state.sd.us Web: www.sdparks.info

SEE AD PIERRE PAGE 77

## Canistota

(E) Lake Vermillion SRA (McCook) From town: Go 5 mi E on paved local road, then 1/2 mi S. WEICOME



**RECREATION:** pavilion, lake swim, boating, canoe-ing, ramp, dock, lake fishing, fishing supplies, play-ground, horseshoes, hiking trails, v-ball.

Pets welcome. Partial handicap access. Open all yr. Facilities fully operational May 1 - Sep 30. Phone: (605)296-3643

Address: 26140 451st Ave, Canistota, SD 57012

See us at woodalls.com

Lat/Lon: 43.596500/-97.188278 Email: lakevermillion@state.sd.us Web: www.sdparks.info

#### SEE AD PIERRE PAGE 77

# Canton



WELCOME

FACILITIES: 118 sites, 108 E, (20/30 amps), 10 no hkups, covered area w/picnic table, cabins, picnic tables, fire rings, grills, wood.

RECREATION: pavilion, lake swim, boating, canoeing, ramp, lake fishing, bsktball, playground, activities, horseshoes, hiking trails, v-ball.

Pets welcome. Partial handicap access. Open all yr. Phone: (605)987-2263

Address: 28767 482nd Ave, Canton, SD 57013

Lat/Lon: 43.219041/-96.570193

Email: newtonhills@state.sd.us Web: www.sdparks.info

**SEE AD PIERRE PAGE 77** 

#### Chamberlain

West Chamberlain Recreation Area (COE - Lake Francis Case) (Brule) 2 mi NW via



US-16 & CR. FACILITIES: 40 sites, 40 no hkups, pic-

nic tables. **RECREATION:** boating, river fishing,

playground

No pets. Partial handicap access. Open May 1 - Oct 31

Phone: (605)487-7847

Address: 394 Powerhouse Rd, Pickstown, SD 57367

Web: corpslakes.usace.army.mil

**SEE AD PIERRE PAGE 77** 

#### Clear Lake

shoes, v-ball.

57201

Corson

Palisades SP

WELCOME

57030

**ball** 



**RECREATION:** pavilion, lake swim, boating, canoe-

ing, ramp, dock, lake fishing, playground, horse-

Pets welcome. Partial handicap access. Open all yr.

Address: 400 W Kemp Ave, Watertown, SD

Facilities fully operational May 1 - Sep 30.

Lat/Lon: 44.714191/-96.478932

Email: lakecochrane@state.sd.us

cabins, picnic tables, fire rings, grills, wood.

Lat/Lon: 43.687645/-96.517166

Email: palisadespark@state.sd.us

RECREATION: river swim, canoeing, river fishing,

golf nearby, playground, horseshoes, hiking trails, v-

Pets welcome. Partial handicap access. Open all yr.

Address: 25495 485th Ave, Garretson, SD

Phone: (605)882-5200

Web: www.sdparks.info

roads

Phone: (605)594-3824

Web: www.sdparks.info

**SEE AD PIERRE PAGE 77** 

**SEE AD PIERRE PAGE 77** 

FACILITIES: 30 sites, 30 E, (30 amps), covered area w/picnic table, cabins, picnic tables, fire rings, grills, wood.

(Rock) From jct I-90 (Corson exit) &

Hwy 11: Go 6-1/2 mi N on Hwy 11,

then 3 mi E & 1-1/2 mi S on access

FACILITIES: 35 sites, 16 E, 19 no hkups, covered area w/picnic table,

#### Custer



(W) Beaver Lake Campground (Custer) Altitude 5618 ft. From jct US-16 & 16-A: Go 3-1/4 mi W on US-16. Enter

on I Optimized States, 23 W&E, 3 E, 57 full hkups, (20/30/50

amps), 50 amps (\$), 9 no hkups, 23 pull-thrus, 9 sites for tents only, WiFi Instant Internet at site, cabins, laundry, Itd groc, ice, picnic tables, fire rings, arills, wood.

☆☆☆☆RECREATION: rec hall, rec room/area, pavilion, equipped pavilion, coin games, 2 swim pools, golf nearby, bsktball, 30 bike rentals, playground, horseshoes, sports field, hiking trails, v-ball, local tours. Rec open to public.

Pets welcome. Partial handicap access. Facilities fully operational Mar 15 - Nov 10. Pool & waterslide open Memorial Day thru Labor Day. Clubs welcome. Rate in 2010 \$25 for 2 persons. MC/VISA/DISC/Debit. Member ARVC, SDCOA. FMCA discount

#### Phone: (800)346-4383 Address: 12005 W Hwy 16, Custer, SD 57730 Lat/Lon: 43.740143/-103.657304 Email: beaverlake@gwtc.net Web: www.beaverlakecampground.net

#### SEE AD THIS PAGE

(W) Big Pine Campground (Custer) Altitude 5329 ft. From Custer: Go 2 mi W on US-16. Enter on R. 🔷🗇 🗇 FACILITIES: 93 sites, 33 W&E, 41 full hkups, (20/30 amps), 19 no hkups, some extd stay sites, 13 pull-thrus, 19 sites for tents only, laundry, Itd groc, ice, picnic tables, fire rings, grills, wood. ♦♦♦RECREATION: rec hall, rec room/area, coin games, bsktball, play equipment, horseshoes, sports field, hiking trails, v-ball, local tours. Pets welcome. Open all yr. Facilities fully operational May 10 - Oct 1. Oct 2 thru May 9-limited services. Clubs wel-come. Rate in 2010 \$22 for 2 persons. MC/VISA/DISC/Debit. Member ARVC, SDCOA.

Phone: (800)235-3981 Address: 12084 Big Pine Rd, Custer, SD 57730 Lat/Lon: 43.74925/-103.64051 Email: bigpine@gwtc.net

Web: www.bigpinecampground.com

16/385: Go 1 mi N on US 16/385. Enter on R. ���FACILITIES: 157 sites, 38 W&E, 69 full hkups, (20/30/50 amps), 50 no hkups, 42 pull-thrus, 50 sites for tents only, cabins, laundry, ltd groc, ice, picnic tables, fire rings, grills, wood. ATION: rec room/area, swim pool, bsktball, playground, v-ball, local tours. Pets welcome. Partial handicap access. Open May 1 - Oct 5. Weather permitting. Clubs welcome. Rate in 2010 \$19.95-24.95 for 2 persons. MC/VISA/DISC/Debit. Member ARVC, SDCOA. FCRV discount. FMCA discount.

Phone: (866)KAMPERS Address: 1116 N 5th St, Custer, SD 57730 Lat/Lon: 43.77686/-103.61296 Email: reservation@rushmorecabins.com Web: www.rushmorecabins.com

#### (SE) Custer SP (Blue Bell Campground) (Custer) Altitude 5000 ft. From jct



US 16A & Hwy 87: Go 5 mi S on Hwy 87 FACILITIES: 35 sites, 13 E, 22 no

hkups, laundry, ltd groc, picnic tables, fire rings, grills, wood.

RECREATION: pavilion, stream fishing, playground, activities, hiking trails.

Pets welcome. Partial handicap access. Open May 1 - Oct 9.

Phone: (605)255-4515 Address: 13329 US Hwy 16 A, Custer, SD 57730 Lat/Lon: 43.716417/-103.481583 Email: custerstatepark@state.sd.us Web: www.sdparks.info

SEE AD PIERRE PAGE 77



(NE) Custer SP (Center Lake Campground) (Custer) Altitude 4686 ft. From jct US 16A & Hwy 87: Go 5 mi NE on Hwy

87 FACILITIES: 71 sites, 71 no hkups, non-flush toilets only, picnic tables, fire rings, grills.

RECREATION: pavilion, lake swim, boating, ramp, dock, lake fishing, activities, hiking trails

Pets welcome. Partial handicap access. Open May 15 - Sep 15. No Reservations. Phone: (605)255-4515

Address: 13329 US Hwy 16 A, Custer, SD 57730

Lat/Lon: 43.807028/-103.428694 Email: custerstatepark@state.sd.us

Web: www.sdparks.info SEE AD PIERRE PAGE 77

# (E) Custer SP (Game Lodge Campground) From town: Go 16 mi E on US 16A.

FACILITIES: 60 sites, 2 E, 58 no hkups, WELCOM laundry, ltd groc, ice, picnic tables, fire rings, grills, wood.

RECREATION: pond fishing, play equipment, activities, hiking trails.

Pets welcome. Partial handicap access. Open Mid April - Oct 31

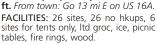
Phone: (605)255-4515

- Address: 13329 US Hwy 16 A, Custer, SD 57730
- Email: custerstatepark@state.sd.us Web: www.sdparks.info

#### SEE AD PIERRE PAGE 77

WELCOME

(E) Custer SP (Grace Coolidge Campground) No. 1 & 2) (Custer) Altitude 4250



**RECREATION:** hiking trails.

Pets welcome. Partial handicap access. Open Mid May - Oct 9. Facilities fully operational Apr 1 - Oct 31. No Reservations

Phone: (605)255-4515

Address: 13329 US Hwy 16 A, Custer, SD 57730

Email: custerstatepark@state.sd.us Web: www.sdparks.info

SEE AD PIERRE PAGE 77

(E) Custer SP (Legion Lake Campground) (Custer) Altitude 5000 ft. From



town: Go 8 mi E on US 16A. FACILITIES: 26 sites, 1 E, 25 no hkups, Itd groc, ice, picnic tables, fire rings, grills, wood.

RECREATION: lake swim, boating, electric motors only, dock, lake fishing, playground, hiking trails. Pets welcome. Partial handicap access. Open Mid

May - Sept 15 Phone: (605)255-4515

Address: 13329 US Hwy 16 A, Custer, SD 57730

Lat/Lon: 43.761806/-103.464389 Email: custerstatepark@state.sd.us Web: www.sdparks.info

#### SEE AD PIERRE PAGE 77

# Custer SP (Stockade Lake Campground North & South) From town: Go 3 mi E on US



16A FACILITIES: 67 sites, 67 no hkups, pic-

nic tables, fire rings, grills, wood. **RECREATION:** lake swim, boating,

ramp, dock, lake fishing, playground, activities, hiking trails

Pets welcome. Partial handicap access. Open May

15 - Labor Day. Phone: (605)255-4515 Address: 13329 US Hwy 16 A, Custer, SD

57730 Lat/Lon: 43.769500/-103.532556 Email: custerstatepark@state.sd.us Web: www.sdparks.info

SEE AD PIERRE PAGE 77



FACILITIES: 39 sites, 39 no hkups, ltd groc, ice, picnic tables, fire rings, grills, wood.

**RECREATION:** lake swim, boating, electric motors only, lake fishing, hiking trails.

Pets welcome. Partial handicap access. Open May 15 - Sept 20

Phone: (605)255-4515 Address: 13329 US Hwy 16 A, Custer, SD 57730

Lat/Lon: 43.843583/-103.563083 Email: custerstatepark@state.sd.us

Web: www.sdparks.info SEE AD PIERRE PAGE 77

#### Fort Pierre

WELCOM

(NE) Downstream North (COE-Lake Oahe)



From town: Go 4 mi N on Hwy 1806. FACILITIES: 161 sites, 161 E, cabins, picnic tables, fire rings, grills, wood.

RECREATION: pavilion, lake/river swim, boating, ramp, dock, lake/river fishing, play-

ground, activities, horseshoes, sports field, hiking trails, v-ball. Rec open to public. Pets welcome. Open Apr 1 - Nov 1.

Phone: (605)223-7722

Address: 20439 Marina Loop Rd, Fort Pierre, SD 57532

Lat/Lon: 44.436194/-100.400611 Email: oahe@state.sd.us

Web: www.sdparks.info

**SEE AD PIERRE PAGE 77** 

Downstream South (COE-Lake Oahe) From town: Go 4 mi N on Hwy 1806.



FACILITIES: 45 sites, 45 E, picnic tables, fire rings, grills, wood. **RECREATION:** pavilion, lake/river

swim, boating, dock, lake/river fishing, playground, horseshoes, hiking trails, v-ball. Rec open to public. Pets welcome. Open Apr 1 - Nov 1.

Phone: (605)223-7722

Address: 20439 Marina Loop Rd, Fort Pierre, SD 57532

Lat/Lon: 44.429861/-100.399694

Email: oahe@state.sd.us

Web: www.sdparks.info

**SEE AD PIERRE PAGE 77** 

## Frankfort

57440

(W) Fisher Grove SP (Spink) 3 mi W on US 212, then 1/2 mi on CR.

FACILITIES: 28 sites, 22 E, (30 amps), WELCOME 6 no hkups, covered area w/picnic table, picnic tables, wood.

BEAVER LAKE

CAMPGROUND

Free Cable & WI-FI

GPS LAT 43.740143 LON 103.657304

75

RECREATION: pavilion, boating, canoeing, ramp, river fishing, playground, hiking trails.

Pets welcome. Open all yr. Facilities fully operational May 1 - Sep 30. No Reservations.

Phone: (605)853-2533 Address: 17290 Fishers Ln, Frankfort, SD

Web: www.sdparks.info

**SEE AD PIERRE PAGE 77** 

Y C

See listing at Custer, SD

Lat/Lon: 44.883461/-98.356702

3 MILES WEST OF CUSTER, SD 3 MILES WEST OF CUSTER, SD 4 Largest RV's, smallest tents 5 Sparkling clean bathrooms New rec hall • Propane Camping cabins & tipis • Camping cabins & tipis • Soav water slide (\$) & heated pool

Frankfort

800-346-4383 • 605-673-2464 12005 W. Hwy 16 57730 E-mail: beaverlake@gwtc.net www.beaverlakecampground.net

Email: lakelouise@state.sd.us

#### Geddes

Pease Creek (SRA) 11 mi W of Lake Andes off SD 1804.



FACILITIES: 23 sites, 23 E, picnic tables.

RECREATION: pavilion, boating, ramp, lake fishing, hiking trails. Pets welcome. Partial handicap access. Open all yr.

Phone: (605)487-7046 Address: 38180 297th St, Lake Andes, SD 57356 Lat/Lon: 43.140208/-98.731855 Email: northpoint@state.sd.us Web: www.sdparks.info

SEE AD PIERRE PAGE 77

## Gettysburg

West Whitlock SRA (Potter) From town: Go 18 mi W on US 212, then 9 mi N on coun-



ty road. FACILITIES: 100 sites, 87 E, 13 no hkups, cabins, picnic tables, fire rings, grills, wood.

**RECREATION:** pavilion, lake swim, boating, ramp, lake fishing, fishing supplies, playground, horse-shoes, hiking trails, v-ball.

Pets welcome. Partial handicap access. Open May 1 - Sep 30.

Phone: (605)765-9410 Address: 16157A West Whitlock Rd, Gettysburg, SD 57442 Email: whitlock@state.sd.us Web: www.sdparks.info SEE AD PIERRE PAGE 77

## Harrisburg

Lake Alvin (SRA) 4 mi E, 1 mi N of Harrisburg off CO 135.



 FACILITIES: no tenting, picnic tables.
 RECREATION: pavilion, lake swim, boating, ramp, dock, lake fishing.

Pets welcome. Open all yr. Phone: (605)987-2263 Address: 28767 482nd Ave, Canton, SD 57013 Email: newtonhills@state.sd.us

Web: www.sdparks.info SEE AD PIERRE PAGE 77

# **Hill City**

(N) Black Hills NF (Sheridan Southside) (Pennington) Altitude 4600 ft. From jet US 16 & US 385: Go 2 mi NE on US 385, then 1-1/2 mi E on FR 392, then 2/10 mi NE on FR 438. FACILITIES: 127 sites, 127 no hkups, 3 pull-thrus, 1 sites for tents only, picnic tables, fire rings, grills, wood. RECRE-ATION: lake swim, boating, canoeing, ramp, dock, lake/stream fishing, activities, hiking trails. Rec open to public. Partial handicap access. Open all yr. No showers. Max stay 14 days.

Phone: (605)574-4402

## **Hot Springs**

(S) Angostura Reservoir SRA (Fall River) From jct Hwy 79 & US 18: Go 2 mi S on US



18, then 3 mi W. FACILITIES: 168 sites, 146 E, (30 amps), 22 no hkups, cabins, ltd groc, picnic tables, grills, wood.

**RECREATION:** pavilion, lake swim, boating, canoeing, kayaking, ramp, dock, lake fishing, playground, horseshoes, hiking trails, v-ball.

Pets welcome. Partial handicap access. Open all yr. Facilities fully operational May 1 - Sep 30.

Phone: (605)745-6996 Address: 13157 N Angostura, Hot Springs, SD 57747 Lat/Lon: 43.345472/-103.421722 Email: angostura@state.sd.us Web: www.sdparks.info SEE AD PIERRE PAGE 77 (N) Wind Cave NP (Elk Mountain Campground) (Fall River) Altitude 4100 ft. From town: Go 10 mi N on US 385, then 1-112 mi W on Visitor Center/Campground Access Rd. Enter on L. FACILI-TIES: 75 sites, 75 no hkups, 20 pull-thrus, picnic tables, fire rings, grills, wood. RECREATION: activities, hiking trails, local tours. Partial handicap access. Open Apr 1 - Oct 31. No showers. No reservations. Phone: (605)745-4600

# Lake City



Fort Sisseton (SP) 10 mi SW of Lake City off of SD 10.

FACILITIES: 14 sites, 10 E, 4 no hkups, 3 sites for tents only, cabins, picnic tables.

**RECREATION:** pavilion, boating, canoeing, kayaking, ramp, dock, lake fishing, horse-shoes, hiking trails.

Pets welcome. Open all yr. Phone: (605)448-5474

Address: 11907 434th Ave, Lake City, SD 57247

Lat/Lon: 45.659398/-97.528266 Email: fortsisseton@state.sd.us Web: www.sdparks.info

#### SEE AD PIERRE PAGE 77

(SW) Roy Lake SP 3 mi W on Hwy 10.



FACILITIES: 102 sites, 88 E, (30 amps), 14 no hkups, covered area w/picnic table, cabins, ltd groc, picnic tables, fire rings, grills, wood.

**RECREATION:** pavilion, lake swim, boating, canoeing, ramp, dock, lake fishing, bsktball, playground, horseshoes, hiking trails, v-ball.

Pets welcome. Partial handicap access. Open all yr. Facilities fully operational Apr 1 - Oct 30.

Phone: (605)448-5701 Address: 11545 Northside Drive, Lake City, SD 57247

Lat/Lon: 45.709686/-97.448804 Email: roylake@state.sd.us Web: www.sdparks.info

SEE AD PIERRE PAGE 77

# Lake Preston

Lake Thompson SRA (Kingsbury) From town: Go 3 mi W on US 14, then 3 mi S on



access road. FACILITIES: 103 sites, 97 E, 6 no

hkups, cabins, picnic tables, fire rings, grills, wood.
RECREATION: lake swim, boating, canoeing, ramp,

lake fishing, fishing supplies, bsktball, playground, horseshoes, hiking trails, v-ball. Rec open to public. Pets welcome. Partial handicap access. Open all yr.

Facilities fully operational May 1 - Oct 30.

- Phone: (605)847-4893 Address: 21176 Flood Club Road, Lake
- Preston, SD 57249

Email: lakethompson@state.sd.us Web: www.sdparks.info

SEE AD PIERRE PAGE 77

#### Lemmon

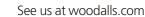
Llewellyn Johns (SRA) 12 mi S of Lemmon on SD 73.

FACILITIES: 10 sites, 10 E, non-flush toilets only, picnic tables. RECREATION: pavilion.

Pets welcome. Open all yr. Phone: (800)710-2267

Address: 19150 Summerville Rd, Shade Hill, SD 57653 Email: shadehill@state.sd.us

Web: www.sdparks.info SEE AD PIERRE PAGE 77



## (S) Shadehill Reservoir SRA (Perkins) Go 14 mi



S on Hwy 73. FACILITIES: 52 sites, 52 E, (30 amps), covered area w/picnic table, cabins, picnic tables, fire rings, grills, wood.

**RECREATION:** pavilion, lake swim, boating, ramp, dock, lake fishing, fishing supplies, playground, horseshoes, sports field, v-ball.

Pets welcome. Partial handicap access. Open all yr. Facilities fully operational May 1 - Sep 30.

Phone: (605)374-5114

Address: 19150 Summerville Rd, Shadehill, SD 57653 Email: shadehill@state.sd.us

Web: www.sdparks.info

SEE AD PIERRE PAGE 77

#### Madison

(SW) Lake Herman SP (Lake) From jct US 81 & Hwy 34: Go 2 mi W on Hwy 34, then

WELCOME 2 mi S on Lake Rd. FACILITIES: 72 sites, 70 E, (20 amps), 2 no hkups, 6 pull-thrus, covered area w/oicoic tables, cabins, picoic tables,

w/picnic table, cabins, picnic tables, grills, wood.

**RECREATION:** pavilion, lake swim, boating, canoeing, kayaking, ramp, dock, lake fishing, playground, horseshoes, hiking trails.

Pets welcome. Partial handicap access. Open all yr. Facilities fully operational May 1 - Oct 30.

Phone: (605)256-5003

Address: 23409 State Park Dr, Madison, SD 57042 Lat/Lon: 43.992944/-97.160306

Email: lakeherman@state.sd.us Web: www.sdparks.info

#### SEE AD PIERRE PAGE 77

(E) Walkers Point SRA (Lake) From jct Hwy 34



& Hwy 19: Go 2 mi S on Hwy 19, then 2 mi E on paved county road, then 1/2 mi N on gravel road (follow signs).

FACILITIES: 43 sites, 42 E, (30 amps), 1 no hkups, cabins, picnic tables, wood.

**RECREATION:** pavilion, lake swim, boating, canoeing, ramp, dock, lake fishing, playground.

Pets welcome. Partial handicap access. Open all yr. Facilities fully operational May 1 - Sep 30.

Phone: (605)256-5003

Address: 23409 State Park Dr, Madison, SD 57042

Lat/Lon: 43.956806/-97.028615 Email: walkerspoint@state.sd.us Web: www.sdparks.info

tables wood

Facilities fully operational May 1 - Sep 30.

Address: RR 1, Corona, SD 57227

Lat/Lon: 45.402196/-96.673074

Email: hartford@state.sd.us

Web: www.sdparks.info

**SEE AD PIERRE PAGE 77** 

Phone: (605)432-6374

SEE AD PIERRE PAGE 77

#### Milbank

Hartford Beach SP (Roberts) 15 mi NW via Hwy 15.

RECREATION: pavilion, lake swim, boating, canoe-

ing, kayaking, ramp, dock, lake fishing, playground,

activities, horseshoes, sports field, hiking trails, v-

Pets welcome. Partial handicap access. Open all yr.

FACILITIES: 43 sites, 36 E, (30 amps),

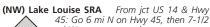
7 no hkups, 1 pull-thrus, covered area

w/picnic table, cabins, ltd groc, picnic



ball

#### Miller





mi W on county road. FACILITIES: 39 sites, 29 E, (30 amps), 10 no hkups, covered area w/picnic

table, cabins, picnic tables, wood. **RECREATION:** lake swim, boating, canoeing, ramp, dock, lake fishing, playground, horseshoes, hiking trails, v-ball.

Pets welcome. Partial handicap access. Open all yr. Facilities fully operational May 1 - Sep 30. MC/VISA/DISC

Phone: (605)853-2533 Address: 35250 191st St, Miller, SD 57362 Lat/Lon: 44.620111/-99.147472 Email: lakelouise@state.sd.us Web: www.sdparks.info

SEE AD THIS PAGE

#### Mobridge



FACILITIES: 124 sites, 124 E, (30 amps), 3 sites for tents only, covered area w/picnic table, cabins, ltd groc, marine gas, picnic tables, fire rings, grills, wood

RECREATION: pavilion, lake swim, boating, ramp, dock, lake fishing, playground, horseshoes, hiking trails

Pets welcome. Partial handicap access. Open all yr. Facilities fully operational May 1 - Sep 30. Phone: (605)845-7112

Address: 12905 288th Ave, Mobridge, SD 57601 Lat/Lon: 45.520694/-100.385389

Email: indiancreek@state.sd.us Web: www.sdparks.info SEE AD THIS PAGE

#### (W) Indian Memorial Recreation Area (COE-



Lake Oahe) 2 mi NW on US 12 FACILITIES: 81 sites, 81 E, marine gas, picnic tables, fire rings, grills. RECREATION: pavilion, boating,

ramp, dock, lake fishing, playground. Pets welcome. Partial handicap access. Open May 9 - Sep 16. MC/VISA.

Phone: (605)845-2252 Address: Mobridge, SD 57601 Lat/Lon: 45.573667/-100.484694 Web: www.reserveusa.com

#### SEE AD THIS PAGE

Revheim Bay (SRA) 1 mi SW of Mobridge off US 12.



FACILITIES: no tenting, non-flush toilets only, picnic tables.

RECREATION: pavilion, lake swim, boating, ramp, dock, lake fishing, playground, horseshoes, hiking trails, v-ball.

Pets welcome. Open all yr Phone: (605)845-7112 Address: 12905 288th Ave, Mobridge, SD 57601

Email: indiancreek@state.sd.us Web: www.sdparks.info

SEE AD THIS PAGE

# North Sioux City

Adams (SNA) 1 mi W, 1/2 mi S off I-29 at McCook Lake

FACILITIES: no tenting, picnic tables. WELCOM **RECREATION:** pavilion, hiking trails.

Pets welcome. Open all yr. Phone: (605)232-0873

Address: 272 Westshore Dr, McCook Lake, SD 57049 Email: adamsnature@state.sd.us Web: www.sdparks.info

SEE AD THIS PAGE

#### Pickstown



(N) North Point Campground (COE-Fort Randall Dam, Lake Francis Case) (Charles Mix) From town: Go 1 mi N on US 281/18, then 1 mi W on access road. Enter at end.

FACILITIES: 111 sites, 111 E, (15/30 amps), 4 pull-thrus, covered area w/picnic table, cabins, picnic tables, fire rings.

RECREATION: pavilion, lake swim, boating, ramp, dock, lake fishing, fishing supplies, golf nearby, play-ground, horseshoes, hiking trails, v-ball.

Pets welcome. Partial handicap access. Open all yr. Phone: (605)487-7046 Address: 38180 297th St, Lake Andes, SD

57356

Lat/Lon: 43.083064/-98.550327 Email: northpoint@state.sd.us Web: www.sdparks.info

SEE AD THIS PAGE

#### Randall Creek Campground (COE-Fort Randall Dam, Lake Francis Case) Dam, Lake Francis Case) (Gregory) From town: Go W on US



281/18 across Ft Randall Dam 1 mi, then S and follow signs. FACILITIES: 132 sites, 132 E, (15/30

amps), cabins, picnic tables, fire rings, grills. **RECREATION:** pavilion, river swim, boating, canoe-ing, ramp, river fishing, golf nearby, bsktball, playground, v-ball.

Pets welcome. Partial handicap access. Open all yr. Facilities fully operational May 1 - Sep 30. Phone: (605)487-7046

Address: 38180 297th St, Lake Andes, SD 57356 Lat/Lon: 43.051021/-98.555139

Email: northpoint@state.sd.us Web: www.sdparks.info SEE AD THIS PAGE

#### Pierre



FACILITIES: 40 sites, 30 E, 10 no hkups, picnic tables. RECREATION: pavilion, boating,

canoeing, kayaking, ramp, lake fishing, golf nearby. Pets welcome. Open all yr.

Phone: (605)223-7722

Address: 20439 Marina Loop Rd, Ft. Pierre, SD 57532 Email: oahe@state.sd.us

Web: www.sdparks.info

#### SEE AD THIS PAGE

(E) Farm Island SRA (Hughes) From town: Go 4 mi E on Hwy 34.



FACILITIES: 90 sites, 90 E, (20/30 amps), covered area w/picnic table, cabins, picnic tables, fire rings, grills, wood

RECREATION: pavilion, river swim, boating, canoe ing, ramp, dock, river fishing, fishing supplies, bskt-ball, playground, horseshoes, hiking trails, v-ball. Pets welcome. Partial handicap access. Open all yr.

Facilities fully operational May 1 - Sep 30. Phone: (605)773-2885 Address: 1301 Farm Island Rd, Pierre, SD

57501 Lat/Lon: 44.350139/-100.279889 Email: farmisland@state.sd.us

Web: www.sdparks.info

#### SEE AD THIS PAGE

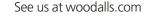
La Framboise Island (SNA) SW side of Pierre. FACILITIES: no tenting, non-flush toilets only, picnic tables.

WELCOME

**RECREATION:** pavilion, boating ramp, dock, lake fishing, hiking trails. boating, Pets welcome. Open all yr.

Phone: (605)773-2885 Address: 1301 Farm Island Rd, Pierre, SD 57501

Email: farmisland@state.sd.us Web: www.sdparks.info SEE AD THIS PAGE





FACILITIES: 17 sites, 17 no hkups, picnic tables

RECREATION: pavilion, boating, ramp, lake fishing.

South Dakota

Pets welcome. Open all yr. Phone: (605)223-7722

Address: 20439 Marina Loop Rd, Ft Pierre, SD 57532

Email: oahe@state.sd.us Web: www.sdparks.info

SEE AD THIS PAGE

WELCOM

(NE) South Dakota Dept of Game, Fish & Parks



Address: 523 East Capitol, Joe Foss Bldg, Pierre, SD 57501 Email: info@state.sd.us

Web: www.campsd.com

SEE AD THIS PAGE

Spring Creek (SRA) 15 mi NW of Pierre off SD 1804



FACILITIES: no tenting, non-flush toilets only. RECREATION: boating, ramp, dock,

lake fishing, golf nearby. Pets welcome. Open all yr.

Phone: (605)223-7722 Address: 610 N Jackson, Pierre, SD 57501 Email: oahe@state.sd.us

Web: www.sdparks.info

SEE AD THIS PAGE



57501

Platte

WELCOME

SEE AD THIS PAGE

(SE) West Bend SRA From jct US 14/US 83 & Hwy 34: Go 26 mi E on Hwy 34, then follow sign 8-1/2 mi S.

FACILITIES: 123 sites, 110 E, (20/30 amps), 13 no hkups, covered area w/picnic table, cabins, picnic tables, fire rings, wood.

**RECREATION:** pavilion, boating, canoeing, ramp, lake fishing, playground, sports field. Pets welcome. Partial handicap access. Open all yr.

Facilities fully operational May 1 - Sep 30. Phone: (605)773-2885 Address: 1301 Farm Island Rd, Pierre, SD

Buryanek (SRA) 18 mi W, 2-1/2 mi N of Platte

Pets welcome. Partial handicap access. Open all yr. Phone: (605)337-2587 Address: 35316 SD Hwy 44, Platte, SD 57369 Lat/Lon: 43.415231/-99.173167

Department of Game, Fish and Parks

www.gtp.sd.gov

1.800.710.CAMP

volunteer info: (605)773.3391

77

Platte

cabins, picnic tables

FACILITIES: 44 sites, 41 E, 3 no hkups,

**RECREATION:** pavilion, lake swim,

boating, canoeing, kayaking, ramp, dock, lake fishing, playground, horse-

Lat/Lon: 44.170744/-99.721022

Email: westbend@state.sd.us

Web: www.sdparks.info

shoes.

Web: www.sdparks.info

SEE AD THIS PAGE

Email: snakecreek@state.sd.us



North Wheeler 16 mi S of Platte off SD 1804. FACILITIES: 22 sites, 15 E, 7 no hkups, non-flush toilets only.

**RECREATION:** pavilion, lake swim, boating, ramp, lake fishing. Pets welcome. Partial handicap access. Open all yr.

Phone: (605)487-7046 Address: 38180 - 297th St, Lake Andes, SD 57356 Lat/Lon: 43.171927/-98.825553 Email: northpoint@state.sd.us Web: www.sdparks.info

**SEE AD PIERRE PAGE 77** 

(SW) Platte Creek SRA (Gregory) From town: Go 6 mi W on Hwy 44, then 10 mi S on Hwy 1804.



FACILITIES: 54 sites, 39 E, (20 amps), 15 no hkups, 15 pull-thrus, ltd groc, picnic tables, fire rings, grills, wood.

RECREATION: pavilion, lake swim, boating, ramp, dock, lake fishing.

Pets welcome. Partial handicap access. Open all yr. Facilities fully operational May - Sep.

Address: 35316 SD Hwy 44, Platte, SD 57369 Lat/Lon: 43.298531/-98.997652 Email: snakecreek@state.sd.us Web: www.sdparks.info **SEE AD PIERRE PAGE 77** 



(W) Snake Creek SRA (Gregory Go 14 mi W on Hwy 44 (Gregory) From town: FACILITIES: 115 sites, 111 E, (20 amps), 4 no hkups, 5 pull-thrus, covered area w/picnic table, cabins, ltd groc, picnic tables, fire rings, grills, wood.

**RECREATION:** lake swim, boating, ramp, dock, lake/pond fishing, bsktball, playground, horseshoes, hiking trails, v-ball.

Pets welcome. Partial handicap access. Open all yr. Facilities fully operational May - Sep.

Address: 35316 SD Hwy 44, Platte, SD 57369 Lat/Lon: 43.389979/-99.119491 Email: snakecreek@state.sd.us Web: www.sdparks.info

SEE AD PIERRE PAGE 77



Seel listing at Spearfish, SD www.blackhills.com/chriscampground

# Pollock

West Pollock (SRA) 3 mi SW of Pollock off SD 1804 FACILITIES: 29 sites, 29 E.



RECREATION: boating, ramp, lake fishing, playground. Pets welcome. Partial handicap access.

Open all y

Phone: (800)710-2267

Address: 12905 288th Ave, Mobridge, SD 57601

Email: indiancreek@state.sd.us Web: www.sdparks.info

SEE AD PIERRE NEXT PAGE (AD#)SD019683

# Rapid City

(S) Lazy J RV Park & Campground (Pennington) From jct I-90 (exit 61) & Us 16 Truck/Hwy 79: Go 9 mi S & W on US 16 Truck, then 1-3/4 mi E on US 16 E. Enter on L. ���FACILITIES: 118 sites, 54 W&E, swim pool, play equipment, local tours. Pets welcome (\$). Open Apr 15 - Oct 15. Clubs welcome. Rate in 2010 \$24.95 for 2 persons. persons. MC/VISA/DISC/Debit. Member ARVC, SDCOA

Phone: (605)342-2751

Address: 4110 S Hwy 16, Rapid City, SD 57701 Lat/Lon: 44.04328/-103.24429 Email: lazyj@qwestoffice.net Web: lazyjrvpark.com

Salem

#### S (S) Camp America (McCook) From jct I-90 (exit 364) & US 81: Go 1-1/4 mi N on US 81. Enter on L. 🔷 🍲 🗘 FACILITIES: 52 sites, 6 W&E, 39 full hkups, (20/30/50 amps), 7 no hkups, some extd stay sites (summer), 17 pull-thrus, 7 sites for tents only, covered area w/picnic table, shower\$, laundry, ltd groc, ice, picnic tables, fire rings, grills, wood. pool, mini-golf (\$), bsktball, playground, horseshoes. Pets welcome. Open May 1 - Oct 30. Clubs welcome. Rate in 2010 \$17 for 4 persons. MC/VISA/DISC/Debit. Member ARVC, SDCOA. FCRV discount. FMCA discount.

Phone: (605)425-9085

Address: 25495 US Highway 81, Salem, SD 57058

Lat/Lon: 43.68861/-97.38893 Email: cmpsalem@triotel.net

Web: www.campsalemsd.com Selby

off US 12 & 83. Lake Hiddenwood (SP)

#### FACILITIES: 14 sites, 7 E, 7 no hkups, WELCOM non-flush toilets only, picnic tables. RECREATION: pavilion, lake swim,

boating, ramp, lake fishing, hiking trails. Pets welcome. Open all yr. Phone: (605)845-7112

Address: 12905 288th Ave, Mobridge, SD 57601

Email: indiancreek@state.sd.us

Web: www.sdparks.info SEE AD PIERRE PAGE 77

#### Sisseton

15 mi NW of Sisseton off of SD Sica Hollow (SP)

FACILITIES: 12 sites, 12 no hkups, WELCOME non-flush toilets only, picnic tables. **RECREATION:** hiking trails.

Pets welcome. Open all yr. Phone: (605)448-5701 Address: 11545 North Shore Dr, Lake City,

SD 57247 Lat/Lon: 45.7421/-97.242668 Email: roylake@state.sd.us Web: www.sdparks.info

SEE AD PIERRE PAGE 77

# Spearfish



(SE) Chris' Camp (Lawrence) From jct US 85 N & I-90: Go 4 mi E on I-90 (exit 14), then 1/2 mi W on Bus-90, then 3/4 mi

S on Christensen Dr. Enter on R. ♦♦♦♦♦♦♦♦♦♦♦
♦♦♦♦
♦
♦
♦
♦
♦
♦
♦
♦
♦
♦
♦
♦
♦
♦
♦
♦
♦
♦
♦
♦
♦
♦
♦
♦
♦
♦
♦
♦
♦
♦
♦
♦
♦
♦
♦
♦
♦
♦
♦
♦
♦
♦
♦
♦
♦
♦
♦
♦
♦
♦
♦
♦
♦
♦
♦
♦
♦
♦
♦
♦
♦
♦
♦
♦
♦
♦
♦
♦
♦
♦
♦
♦
♦
♦
♦
♦
♦
♦
♦
♦
♦
♦
♦
♦
♦
♦
♦
♦
♦
♦
♦
♦
♦
♦
♦
♦
♦
♦
♦
♦
♦
♦
♦
♦
♦
♦
♦
♦
♦
♦
♦
♦
♦
♦
♦
♦
♦
♦
♦
♦
♦
♦
♦
♦
♦
♦
♦
♦
♦
♦
♦
♦
♦
♦
♦
♦
♦
♦
♦
♦
♦
♦
♦
♦
♦
♦
♦
♦
♦
♦
♦
♦
♦
♦
♦
♦
♦
♦
♦
♦
♦
♦
♦
♦
♦
♦
♦
♦
♦
♦
♦
♦
♦
♦
♦
♦
♦
♦
♦
♦
♦
♦
♦
♦
♦
♦
♦
♦
♦
♦
♦
♦
♦
♦
♦
♦
♦
♦
♦
♦
♦
♦
♦
♦
♦
♦
♦
♦
♦
♦
♦
♦
♦
♦
♦
♦
♦
♦
♦
♦
♦
♦
♦
♦</p

W&E, 57 full hkups, (20/30/50 amps), 40 no hkups, 47 pull-thrus, 39 sites for tents only, WiFi Instant Internet at site, WiFi Internet central location, covered area w/picnic table, cabins, shower\$, laundry, ltd groc, ice, picnic tables, fire rings, grills, wood

to public.

Pets welcome. Partial handicap access. Open all yr. Facilities fully operational Apr 15 - Oct 30. Clubs welcome. Rate in 2010 \$19 for 4 persons. Member ARVC, SDCOA

Phone: (800)350-2239 Address: 701 Christensen Drive, Spearfish,

- SD 57783 Lat/Lon: 44.47065/-103.82661

Email: Chriscamp@blackhills.com Web: www.blackhills.com\chriscampground SEE AD THIS PAGE

SEE AD THIS PAGE (SW) Spearfish City Campground (Lawrence) From jct US 85 N & I-90: Go 2 mi E on I-90 (exit 12), then 9 blocks W on Jackson Blvd, then 9 blocks S on Canyon St. Enter on L. FACILITIES: 163 sites, 63 full hkups, (20/30/50 amps), 100 no hkups, ice, picnic tables, fire rings, grills, wood. RECREATION: stream fishing, bsktball, golf nearby, playground, tennis, hiking trails, v-ball. Rec open to public. Pets wel-come. Partial handicap access. Open all yr. Facilities fully operational Mid May - Oct 1. Phone: (605)642-1340 Phone: (605)642-1340

#### Springfield

Springfield (SRA) 1 mi E of Springfield off SD



FACILITIES: 21 sites, 20 E, 1 no hkups, cabins, picnic tables.

**RECREATION:** pavilion, boating, ramp, dock, lake fishing, golf nearby, playground, hiking trails Pets welcome. Open all yr.

Phone: (605)668-2985

Address: 43349 SD Hwy 52, Yankton, SD 57078 Lat/Lon: 42.855881/-97.884587 Email: springfieldrec@state.sd.us

Web: www.sdparks.info **SEE AD PIERRE PAGE 77** 

## Sturgis

WELCOM

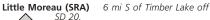
Bear Butte (SP) 6 mi NE of Sturgis off of SD 79.

FACILITIES: 16 sites, 16 no hkups, non-flush toilets only, picnic tables. **RECREATION:** pavilion, boating, ramp, dock, lake fishing, horseshoes, hiking trails, v-ball.

Pets welcome. Open all yr.

Address: E Hwy 79, Sturgis, SD 57785 Email: bearbutte@star.sd.us Web: www.sdparks.info

# Timber Lake



FACILITIES: 5 sites, 5 no hkups, picnic tables.

RECREATION: pavilion, river swim, boating, ramp, dock, lake fishing, sports field.

Pets welcome. Open all yr. Phone: (605)374-5114

- Address: 19150 Summerville Rd, Shade Hill,
- SD 57653 Email: shadehill@state.sd.us
- Web: www.sdparks.info
- **SEE AD PIERRE PAGE 77**

Phone: (605)347-5240

WELCOME



# Vermillion

Spirit Maund (SHP) 5 mi N of Vermillion off SD



FACILITIES: non-flush toilets only. **RECREATION:** hiking trails.

Phone: (800)710-2267 Address: 28767 482nd Ave, Canton, SD 57013 Lat/Lon: 42.867608/-96.954431

Email: spiritmound@state.sd.us Web: www.sdparks.info

**SEE AD PIERRE PAGE 77** 

#### Watertown

(W) Pelican Lake SRA From town: Go 7 mi SW on US 212 WELCOME

FACILITIES: 46 sites, 46 E, (30 amps), covered area w/picnic table, cabins,

picnic tables, grills **RECREATION:** pavilion, lake swim, boating, ramp, dock, lake fishing, golf nearby, playground, horseshoes, hiking trails.

Pets welcome. Partial handicap access. Open all yr. Phone: (605)882-5200

Address: 400 W Kemp Ave, Watertown, SD 57201

Lat/Lon: 44.852222/-97.208449 Email: pelicanlake@state.sd.us Web: www.sdparks.info SEE AD PIERRE PAGE 77

(W) Sandy Shores SRA From town: Go 5 mi W on US 212.



FACILITIES: 20 sites, 12 E, (30 amps), 8 no hkups, covered area w/picnic table, picnic tables, fire rings, grills. RECREATION: pavilion, lake swim, boating, canoeing, ramp, dock, lake fishing, golf

nearby, playground, horseshoes, v-ball. Pets welcome. Partial handicap access. Open all yr.

Facilities fully operational May 1 - Sep 30. Phone: (605)882-5200

Address: 400 W Kemp Ave, Watertown, SD 57201

Lat/Lon: 44.893844/-97.240953 Email: sandyshore@state.sd.us Web: www.sdparks.info

**SEE AD PIERRE PAGE 77** 

#### Waubay

(N) Pickerel Lake SRA From jct US 81 & US 12: Go 11-1/2 mi W on US 12, then 11-1/2 mi N on Bituminous Road.



FACILITIES: 77 sites, 69 E, (30 amps), 8 no hkups, 4 pull-thrus, covered area w/picnic table, cabins, picnic tables, wood

RECREATION: lake swim, boating, ramp, dock, lake fishing, bsktball, playground, horseshoes, sports field, hiking trails, v-ball.

Pets welcome. Partial handicap access. Open all yr. Phone: (605)486-4753

Address: 12980 - 446th Ave, Greenville, SD 57239

Lat/Lon: 45.485552/-97.248139 Email: pickerellake@state.sd.us Web: www.sdparks.info

SEE AD PIERRE PAGE 77

#### Yankton

(W) Chief White Crane (COE-Lewis & Clark



Lake) (Yankton) From town: Go 5 mi W on Hwy 52, then 2 mi S on Toe Rd. Enter at end.

FACILITIES: 146 sites, 144 E, 2 no hkups, 12 sites for tents only, covered area w/picnic table, cabins, picnic tables, fire rings.

RECREATION: pavilion, lake swim, boating, canoeing, kayaking, ramp, dock, lake/river fishing, bsktball, playground, horseshoes, hiking trails, v-ball. Rec open to public.

Pets welcome. Partial handicap access. Open May 1 - Sep 30. MC/VISA.

Phone: (605)668-2985 Address: 43349 SD Hwy 52, Yankton, SD 57078

Lat/Lon: 42.851249/-97.460067 Email: chiefwhitecrane@state.sd.us Web: www.sdparks.info

SEE AD PIERRE PAGE 77

Everywhere RVe

CAN CAMPGROUND DIRECTORY

LYNI.



(W) Lewis & Clark SRA (Yankton) From town. Go 6 mi W on Hwy 52.



FACILITIES: 374 sites, 374 E, covered area w/picnic table, cabins, Itd groc, ice, picnic tables, fire rings, grills, wood

**RECREATION:** pavilion, lake swim, boating, canoe-ing, ramp, dock, lake/river fishing, golf nearby, play-ground, horseshoes, hiking trails, v-ball. Rec open to public.

Pets welcome. Partial handicap access. Facilities fully operational May 1 - Oct 30. Phone: (605)668-2985

# Address: 43349 SD Hwy 52, Yankton, SD

57078 Lat/Lon: 42.867723/-97.521526 Email: lewis-clark@state.sd.us Web: www.sdparks.info

**SEE AD PIERRE PAGE 77** 

(W) Pierson Ranch (COE-Lewis & Clark Lake)



(Yankton) From town: Go 5 mi W on Hwy 52, then 1/2 mi S on Toe Rd. FACILITIES: 67 sites, 67 E, (30 amps), 6 sites for tents only, covered area w/picnic table, cabins, picnic tables,

fire rings, grills **RECREATION:** pavilion, lake swim, boating, electric motors only, canoeing, lake/river fishing, bsktball, playground, activities (wkends), tennis, horseshoes, sports field, hiking trails, v-ball. Rec open to public.

Pets welcome. Partial handicap access. Open all yr. Facilities fully operational May 1 - Sep 30. Phone: (605)668-2985

Address: 43349 SD Hwy 52, Yankton, SD 57442 Lat/Lon: 42.873642/-97.482168 Email: lewis-clark@state.sd.us

Web: www.sdparks.info

SEE AD PIERRE PAGE 77





# Journeys Begin Here

Pre-order your 2012 North American **Campground Directory** 

The 2012 North American Campground Directory is the largest, most complete and reliable source of camping information available. Pre-order your 2012 Directory and you can count on 300,000+ changes from your current edition! Plus, pre-order before November 1, 2011, and we'll honor the crazy price of only **\$12**! -a savings of 54% off the retail price.

Call 1-877-680-6155 and mention promo code 287Z to get the special price.

Also connect with us online at woodalls.com blog.woodalls.com and facebook.com/woodalls